Application #: 38

1547 - Elizabeth River Trail Larchmont Trailhead

Application Details

Funding Opportunity: 1525-Preservation Trust Fund (PTF) - FY23 - Spring Round

Funding Opportunity Due Date: Mar 7, 2023 5:00 PM
Program Area: Preservation Trust Fund

Status:SubmittedStage:Final Application

Initial Submit Date:Feb 21, 2023 2:47 PMInitially Submitted By:Stephen ZurekLast Submit Date:Mar 6, 2023 3:40 PMLast Submitted By:Stephen Zurek

Contact Information

Primary Contact Information

Active User*: yes

Type: External User

Name*: Mr. Stephen Middle Name Zurek

Salutation First Name Last Name

Title:

Email*: stephen.zurek@norfolk.gov

Address*: 220 Boush Street

Norfolk Virginia 23510

City State/Province Postal Code/Zip

Phone*: (757) 605-8554 Ext.

Phone ####-#####

Fax: ###-####

Comments:

Organization Information

Status*: Approved

Organization Name*: City of Norfolk

Organization Type*: Local Government

Tax Id: 546001455

Organization Website: https://www.norfolk.gov/3443/Parks-Recreation

Address*: 220 Boush Street

Norfolk Virginia 23510-

City State/Province Postal Code/Zip

Phone*: 757-605-8554 Ext.

###-###-####

Fax: ###-###

Benefactor:

Vendor ID:

Comments:

PTF Application

Project Information

The project title will be used in public relations and grant documents should funding be awarded.

Is the project title the same as the

application title?*:

Type of Applicant*:

Local Government

Yes

N/A

Would you like to be considered for any other VOF grant program if eligible?

Other VOF Grant Program*: Yes

Land Protection Plan

Projects may consist of land acquisition, easement acquisition, and/or components critical for public use of the land such as infrastructure and the associated necessary engineering, design, and planning. Land protection is a required deliverable for all projects.

Select the real estate structure that best Land protection of owned parcel(s)

describes the project*:

Please name specific land protection

partner:

If requesting VOF as holder of real-estate interest, please contact VOF at grants@vof.org before submitting the application. VOF will review request and determine if they are best partner.

Is documentation of land protection

partner/method included with this

application?

Proposals with a confirmed land protection partner are more competitive.

*.

Project Location

(latitude/longitude required*, other location info such as street address or tax parcel ID optional)

*See Google Maps Guide for directions on using Google Maps or contact grants@vof.org to ask for help getting latitude/longitude coordinates.

Project Location*: 36.889880 -76.305662

Latitude (00.00000) Longitude (-00.00000)

Please provide any additional information to help locate the project site.

Other Location Information 6525 Hampton Boulevard, Norfolk, VA 23508

(such as street address or tax parcel ID): Other Location Info

The number of acres indicated below will be required to be protected in perpetuity should the proposal be awarded funding.

Total Acres to Be Protected*: 3.98

A GIS boundary for the property is requested if available.

GIS Boundary of Property/

Yes

Project Area Available?

(shapefile/geodatabase/KML/KMZ)*:

If uploading shapefile(s), geodatabase, or multiple KML/KMZ files, please upload a single compressed/zip file with all spatial data in it. If uploading a single KML or KMZ file, please upload the one file directly.

Please Attach: Libraries.shx

Provide a brief summary of this project in the space below.

Brief Summary*:

This project focuses on establishing the Larchmont Trailhead for the Elizabeth River Trail. The trailhead will include asphalt trail improvements, accessibility improvements, new signage, and a kayak launch.

Project Description

Describe the property, including the existing conditions (size and composition of property, natural resource values, recreational, scenic, and cultural resources, and/or significant landscape features).

Project Description*:

An impassioned effort is underway to re-energize and enhance the entire length of the Elizabeth River Trail with the addition of trailhead access points. This project focuses on Larchmont Trailhead, which includes asphalt trail improvements, accessibility improvements, signage, and a kayak launch for a new water access point to the Lafayette River Trail.

Describe the planned method of land protection for this project (i.e., how the PTF requirement for a conveyance of real estate interest to VOF or a locality will be met)

Land Protection*:

The 3.98 acres is City owned property, which will be dedicated to recreation and open space.

List the proposed goals and objectives of the project.

Goals and Objectives*:

The objective of the Larchmont trailhead is to encourage outdoor recreation by enhancing a starting point for all trail users. Improvements will include upgraded trail surfaces and alignment, accessible routes of travel from the parking area to the trail, implementation of a new kayak launch to encourage the use of blue way trails, and open space improvements for additional recreational opportunities at the library. This effort will reinforce the protection and preservation of open green space around the library.

Is this project part of a larger movement (e.g. Have other projects of a similar nature happened near this one? Is this one of many that are ongoing in this area?)

Part of a Larger Movement*:

The Elizabeth River Trail is an urban bike and pedestrian path providing recreational and educational opportunities as well as an alternate route for commuters. The 10.5-mile trail runs along the waterfront from the Port of Virginia, behind the Larchmont Library, through downtown Norfolk, and east towards Virginia Beach. In partnership with the City of Norfolk, the Elizabeth River Trail Foundation is actively pursuing improvements to the entire trail, along with the addition of 11 trailhead access points. Several other trailheads along the trail are in various stages of planning and development, including the Old Dominion University and Norfolk State University locations. In addition, this project will strengthen improvements and planning efforts for blue way trails which are underway.

How will this area be managed in the future?

Future Management*:

Assets of the Elizabeth River Trail (ERT) are maintained by the City of Norfolk's Departments of General Services, Public Works, and Parks and Recreation. This trailhead will continue to be maintained by the same entities, along with various volunteer efforts such as the ERT's active volunteer corps and trail ambassador program. Recruitment for these programs comes from local scout troops and public schools and universities, and they focus on maintenance, beautification projects, and litter clean ups.

Plan and Policy Alignment

Local Comprehensive Plan or Master Plan*: Yes

Date of Plan: 12/05/2022

Page #: 15

Cut and paste the relevant plan excerpt below or provide the URL if you have one:

Relevant Plan Excerpt:

Per the Parks and Rec Master Plan Assessment, the top priority for investment for facilities and amenities is walking and biking trails, along with kayak and canoe launches ranking at 62.6 percent.

Regional Plan*: Yes

Name of Regional Plan: Hampton Roads Transportation Planning Organization, South Hampton Roads Trail

Date of Plan: 09/01/2020

Page #: 1

Cut and paste the relevant plan excerpt below or provide the URL if you have one:

Relevant Plan Excerpt:

The South Hampton Roads Trail includes the Elizabeth River Trail. https://www.facebook.com/SouthHamptonRoadsTrail

Virginia Outdoors Plan*: Yes

Year of Plan: 2018

Page #: 8.5, 8.8

Cut and paste the relevant plan excerpt below or provide the URL if you have one:

Relevant Plan Excerpt:

Identify and close the gaps in the statewide trails system and create linkages between communities and open space.

https://www.dcr.virginia.gov/recreational-planning/document/vopchapt08.pdf

Does this project meet stated economic goals of VEDP or another state agency? Examples include land focused economic development (Ag &Forestry Industries, brownfields redevelopment)

VEDP or Another State Agency Plan*: Yes

Year of Plan: 2023

Page #:

Cut and paste the relevant plan excerpt below or provide the URL if you have one:

Relevant Plan Excerpt:

In collaboration with the VEDP, the site is located in a Tourism Zone under Norfolk's Economic Location-based incentivized areas. https://norfolkdevelopment.com/norfolks-interactive-mapper/

Additional State Plan Bluegrass to Beaches Trail Plan

(if applicable):

Year of Plan: 2015

Cut and paste the relevant plan excerpt below or provide the URL if you have one:

Relevant Plan Excerpt:

https://www.virginiadot.org/programs/beaches to bluegrass conceptual trail plan.asp https://www.dcr.virginia.gov/recreational-planning/trailb2b

Additional State Plan

(if applicable):

Year of Plan: 0

Cut and paste the relevant plan excerpt below or provide the URL if you have one:

Relevant Plan Excerpt:

Does project contribute to coastal resilience?

Coastal Resilience*: Yes

Please provide support documentation (examples would include plan citation, models supporting the project etc.)

Support Documentation:

The City of Norfolk's Resilience Strategy, Goal 1 is to "Design the Coastal Community of the Future". Under this goal, Strategy 3 is to "Create a place where people want to live, work, and play". Norfolk's coastal access is a strong foundation for attracting and retaining residents. In addition to protecting the coastline, Norfolk must strengthen its identity as a vibrant, attractive place for residents and businesses alike.

Does project meet any other state defined policy goals? (Public Drinking Water, Carbon Sequestration, Nutrient Mtigation, Impaired Streams, etc.?)

Other State Defined Policy Goals*: No

Use the space below to briefly describe any other plans that support this project, including relevant excerpts:

Other Plans:

Does this property have undocumented historic or cultural resources?

Historic or Cultural Resources*: No

Project Purpose

Select the purpose that best fits the objectives of the project.

If you are uncertain which best summarizes your project, please contact grants staff (grants@vof.org).

Purpose*: Provide public access

Please select which category best describes the project.

Category: Trail Improvements

Public Access Characteristics

Calendar*: The project site will be open to the public daily (excluding nights/holidays).

Please choose one.

Additional Information:

Parks throughout the City are typically closed between sunset and sunrise.

Area*: 100% of the project site will be open to the public.

Please choose one.

Additional Information:

Larchmont Library is located between the Lafayette River and Hampton Boulevard, one of the busiest thoroughfares in Norfolk.

Accessibility*:

The project site has public parking., The project site is accessible by foot, bike, scooter, etc. (connected to sidewalk or an existing public park)., The project site is accessible by public transportation.

Select all that apply.

Additional Information:

Water access is an important need for residents of the City of Norfolk, and this site acts as a terminus to the Lafayette River Trail which is approximately 9 miles long. A launch site is needed in the Larchmont area, which will allow paddlers to access 362+ acres of tidal wetlands on calm waters.

Community Description

Describe the community being served by this project.

Describe the importance of this project to the community and address how this project will better serve the community.

Community Description*:

This project will serve all residents of the City of Norfolk. They City's population is approx. 248,416 residents, with an 0.23% average annual growth since 2010, and estimated 254,994 residents by 2035. Median Age is 31, with the largest age segment between 18-34, which is expected to slowly change to 55+ by 2035. Race/ethnicity is 45 percent White, 43 percent Black/African American, and 9 percent Hispanic. Median household income is \$50,260, and per capita income \$27,169. At the time of a 2016 health study, the city of Norfolk had a 31% obesity rate.

https://www.norfolk.gov/DocumentCenter/View/25298/Norfolk-Community-Health-Status-42816?bidId=

Describe how the community has been involved in the development of this proposal and/or will be involved in the implementation of this project. Describe how community support is shown for this project.

Community Involvement*:

Since 2018, there have been over 175 public presentations to Civic Leagues, Universities, Business Associations, Environmental Associations, Clubs and Recreational groups regarding the 11 planned trailheads for the ERT. Each Trailhead has received enthusiastic support.

 $How does this project address \ a \ specific \ need \ in \ the \ community or \ provide \ a \ unique \ service \ to \ the \ community?$

Community Need/Service*:

As mentioned above, trails are the top recreational investment priority for the Norfolk community, and access to water is highly desired due to limited public access in this area.

If yes, please describe what type of public access might be considered below.

Please Describe*:

Is the property an active, working farm?*:

Describe Activity*:

Does the property have, or has the owner begun the process of obtaining, a farm management plan that specifies Best Management Practices (BMPs) that will be implemented in the daily operation of the farm?

Farm Management Plan*:

Please list the type of farm management plans that will be followed (examples include conservation plan, nutrient management plan, resource management plan, etc.).

Type of Plans*:

Have Best Management Practices (BMPs) been implemented on the farm?

BMPs implemented*:

Describe what practices are being utilized on the farm.

Describe Practices*:

Is the property in active timber production?

*.

Describe Activity*:

Does the property have, or has the owner begun the process of obtaining a written forest stewardship management plan?

Forest Stewardship Management Plan*:

Has the property been recognized by any programs or received any special designations? (Examples include clean water farm award, grand basin winner)

Property Recognized*:

Please List*:

Has the property been recognized as a Virginia Century or Bicentennial Farm?

Virginia Century or Bicentennial Farm*:

Additional Information:

Has the property been recognized as a Virginia Century Forest?

Virginia Century Forest*:

Additional Information:

Partnerships

Partners	Type of Support/Involvement
Elizabeth River Trail Foundation	Non-profit responsible for master planning, fundraising and activating the trail.

Funding

While the budget section of this application must be completed, which includes documentation of any matching funds, please use the space below to describe any details about the budget or funding that could not be captured in a chart format.

How Will Funds be Budgeted*:

Funds will be budgeted through the following project stages: 1. Complete design process 2. Permitting and approvals 3. Procurement 4. Mobilization 5. Construction 6. Project close-out

Explain if the grant funding is a key component to getting the project started or completed.

Grant Funding*:

Grant funding is a key component of project implementation. The City's Capital Improvement Plan funding is not currently available, and the Elizabeth River Trails Foundation's funding is currently being directed toward eastern expansion of the trail.

Address how reduced funding would impact the scope of the project. Please address viability and scope at 75% and 50% of the requested funding.

Reduced Funding*:

If reduced funding needs to be considered, implementation of the project will require phasing. The first phase would most likely include installation of the kayak launch and access path. The second phase would most likely include implementation of the remaining trailhead improvements and would require supplemental funding. A potential source of supplemental funding could be included in a future Capital Improvement Plan from the City, or from the Elizabeth River Trail Foundation, if available.

Additional Information

Is there additional information to be shared No about this project?*:

Estimated Timeline/Plan of Work

Estimated Timeline/Plan of Work

	Completion			
Start Date	Date	Activity	Status	Responsible Party
10/01/2020	01/04/2021	Preliminary plans completed	Completed	Elizabeth River Trail Foundation / consultant
02/02/2023	03/07/2023	Grant applicaton	Completed	City of Norfolk, Department of Parks and Recreation
07/05/2023	07/05/2023	Award of grant and continuation of project	Not yet	City of Norfolk, Department of Parks and Recreation
			started	
07/05/2023	10/02/2023	Complete plans and request proposals for construction from a current Public	Not yet	City of Norfolk, Departments of Parks and Recreation
		Works IDQ contractor	started	and Public Works
08/07/2023	10/02/2023	Apply for permits	Not yet	City of Norfolk, Department of Parks and Recreation
			started	
08/07/2023	12/04/2023	Begin procurement process for the kayak launch	Not yet	City of Norfolk, Departments of Parks and Recreation
			started	
11/01/2023	12/04/2023	Award contract for construction	Not yet	City of Norfolk, Department of Parks and Recreation
			started	and Public Works
01/03/2024	07/10/2024	Construction duration	Not yet	City of Norfolk, Department of Parks and Recreation
			started	and Public Works
07/11/2024	08/05/2024	Project acceptance process with VOF, submit final report	Not yet	City of Norfolk, Departments of Parks and Recreation
			started	

Budget

Budget

ltem	Expense Estimated or Actual Cost?			
Trailhead improvements	\$404,625.00 Estimated			
	\$404,625.00			

Other Fund Sources

Match	If other,	If Grant Program, please list Grant Funding	Funding	If requested, please list the anticipate	dMatch	It other,	Planned	Match	
Source	please list	Source Name	Status	award date	Туре	please list	Use	Amount	
	No Data for Table								

Budget Summary

Total Requested Amount: \$404,625.00

Total Match Amount: \$0.00

Total Project Cost: \$404,625.00

Match Percentage: 0.00%

Supplemental Material

Required Supplemental Material

Named Attachment	Required	Description	File Name	Туре	Size	Upload Date
Aerial photograph with property boundary	✓	Aerial view Larchmont Library	Aerial view Larchmont Library.pdf	pdf	11	03/06/2023
shown					MB	03:03 PM
Locality tax map with parcel highlighted	✓	Larchmont Library Property Record Card	Larchmont Library Record Card City of Norfolk -	pdf	484	03/06/2023
			NORFOLK AIR.pdf		KB	03:32 PM
Photographs showcasing the property,	✓	Photographs of existing conditions at	Photos of ERT Larchmont Library.pdf	pdf	548	03/06/2023
community, or project		Larchmont Library			KB	02:29 PM

Optional Supplemental Material

Description	File Name	Туре	Size	Upload Date
Cost Estimate	ERT Larchmont Trailhead Cost Estimate.pdf	pdf	375 KB	03/06/2023 02:29 PM
Elizabeth River Trail Overview Map	ERT Overview Map.pdf	pdf	4 MB	03/06/2023 03:07 PM
ERT Larchmont Trailhead Proposed Plans	ERT Larchmont Trailhead Plans.pdf	pdf	5 MB	03/06/2023 03:38 PM
Existing kayak launch sites in the City	Kayak-Launch-sites_202205091048460329.pdf	pdf	564 KB	03/06/2023 02:29 PM
Letter of Support from Elizabeth River Trail Foundation	VA Outdoors Foundation Grant Letter of Support.pdf	pdf	54 KB	03/06/2023 02:29 PM
Norfolk Water Access and Waterway Trails Map	Norfolk Water Access and Waterway Trails Map.pdf	pdf	13 MB	03/06/2023 03:14 PM
South Hampton Roads Trail map	vb-trail-south-hampton-roads-trail.pdf	pdf	1 MB	03/06/2023 02:29 PM



City of Norfalk - NORFOLK AIR

Tax Account: 80342415 6525 HAMPTON BOULEVARD

Total Value \$3,788,000

REAL ESTATE PROPERTY DETAIL

Account Number	80342415
GPIN	1429448978
Parent Account	-
Neighborhood	140390
Owner Name	City Of Norfolk
Property Address	6525 HAMPTON BOULEVARD
Property Use	Norfolk Libraries
Building(s)	C01
Plate	0463
House Plate Number	57
Mailing Address	810 Union St Rm 900 Norfolk VA 23510-2717
Legal Description	Larchmont Public Library, Lots 1-6 & 23-27 Blk 2, Larchmont
Parcel Approximate Area (Sq Ft)	173,569 sqft
Parcel Approximate Acreage	3.9846 acres
Account Number	80342415

Account Number	80342415
GPIN	1429448978
Parent Account	-
Neighborhood	140390
Owner Name	City Of Norfolk
Property Address	6525 HAMPTON BOULEVARD
Property Use	Norfolk Libraries
Building(s)	C01
Plate	0463
House Plate Number	60
Mailing Address	810 Union St Rm 900 Norfolk VA 23510-2717
Legal Description	Larchmont Public Library, Lots 1-6 & 23-27 Blk 2, Larchmont
Parcel Approximate Area (Sq Ft)	173,569 sqft
Parcel Approximate Acreage	3.9846 acres

CIVIC

Please note that Districts have been updated based on the 2020 census. Your District may be different in upcoming elections. Please visit the Future Election District Dashboard to view your new district.

Polling

Precinct Number/Name: 208/Larchmont Library
Polling Location: Larchmont Branch Library
Polling Address: 6525 Hampton Boulevard

VA House of Delegates

District / Representative: 89 / Jackie Hope Glass

Phone Number: (804) 698-1089 Email: DelJGlass@house.virginia.gov

Website: Go to Website

US House of Representatives

District / Representative: 3 / Robert C Scott

Phone Number: (202) 225-8351

Website: Go to Website

Ward/Superward

Ward / Representative: 2 / Courtney Doyle

Website: Go to Website

Superward/Representative: 6 / Andria P McClellan

Website: Go to Website

VA Senate

District / Representative: 6 / Lynwood Lewis

Phone Number: (757) 787-1094 **Email:** district06@senate.virginia.gov

Website: Go to Website

Civic League

Civic League: Larchmont/ Edgewater

President: Nate Kinnison

Email: leclwebmaster@gmail.com

Meeting Location: Larchmont United Methodist Church Meeting Time / Frequency: 7:00 pm / Bi-monthly, 3rd Thursday

For more information, contact the City of Norfolk Office of Elections

Phone: 757-664-4353

Hours: Monday through Friday 8:30 a.m. to 5:00 p.m. https://www.norfolk.gov/706/Office-of-Elections

BUILDING PERMITS

The Building Permits list is limited to a maximum of 10 items displayed.

For more Building Permits information, please visit:

NorfolkOpenData

No building permits to display.

CODE ENFORCEMENT CASES

No code enforcements to display.

SPECIAL PROGRAMS

No special programs to display.





LARCHMONT LIBRARY – EXISTING CONDITIONS



Looking south from library driveway onto Hampton Blvd.



Looking west from Hampton Blvd. into library parking lot



Elizabeth River Trailhead destination at the Larchmont Library



View of the Elizabeth River Trail entering Larchmont library property



PARKS & RECREATION



View of the path approaching the shoreline



View through existing shoreline vegetation





Location of the proposed kayak launch


ERT Larchmont Library Trailhead Date: February 2023

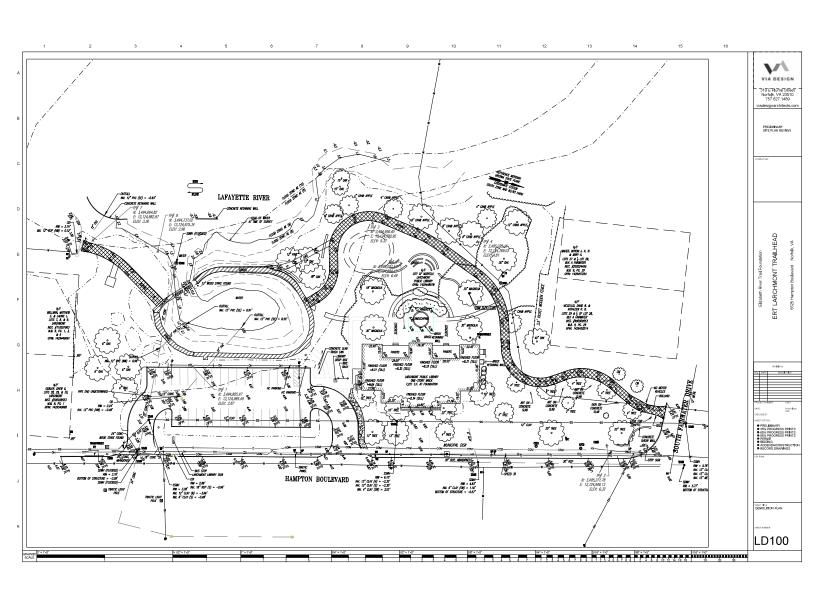
PRELIMINARY COST ESTIMATE

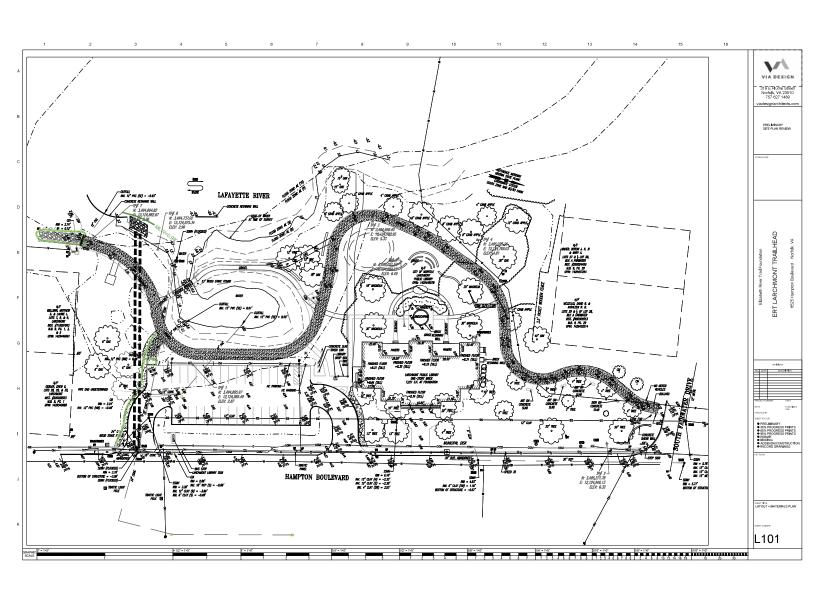
	Material	Qty.	Unit Cost	Unit	Subtotal	
Site Work						
	E&S Silt Fence / Tree Protection	3200	\$3	lf	\$9,600	
	Construction Entrance	1	\$2,500	Is	\$2,500	
	Demo - shrubs, tree, sidewalk, pavers	1	\$7,500	Is	\$7,500	
	Earthwork (Path & Stormwater)	1000	\$6	sy	\$6,000	
	Portable toilet	1	\$2,025	ea	\$2,025	
	Tipping Fees	48	\$14	cy	\$648	
	Contract Hauling	48	\$10	cy	\$486	
	Post & Chain	150	\$30	lf	\$4,500	
	Tactile Warning Strip 2'x12'	2	\$1,200	ea	\$2,400	
	Bollards	2	\$800	ea	\$1,600	
	Asphalt MU Path - Reclaimed					
	Mill Existing	801	\$25	sy	\$20,025	
	Hot Mix Asphalt - 2"	89	\$250	ton	\$22,250	
	Asphalt MU Path - New					
	Stone Base	40	\$65	ton	\$2,600	
	Hot Mix Asphalt - 4"	73	\$250	ton	\$18,250	
	Concrete Sidewalk	118	\$85	sy	\$10,030	
	Stone dust path	291	\$12	sy	\$3,492	
	Edging, Aluminum	324	\$15	lf	\$4,860	
	Kiosk	1	\$12,000	ls	\$12,000	
	Table	1	\$4,500	ea	\$4,500	
	Bench	3	\$2,200	ea	\$6,600	
	Bike Rack	1	\$800	ea	\$800	
	Sign	1	\$10,000	ea	\$10,000	
	Water Fountain	1	\$15,000	ea	\$15,000	
	Rammed Earth Walls	450	\$50	sf	\$22,500	
	Play Accessories	1	\$15,000	ls	\$15,000	
Affordable Floating Docks		1	\$75,000	ls	\$75,000	
	Piles, 10" dia. with cap	4	\$1,200	ea	\$4,800	
	Gangway onshore connection	1	\$6,500	ea	\$6,500	
	Soil testing/final design	1	\$25,000	ls	\$25,000	
	Landscape (CBPA mitigation)	1000	\$8	sf	\$8,244	
	Seed	3200	\$1	sf	\$1,600	
			SITE CON	STRUCTION SUBT	OTAL	\$326,31
SITE CONSTRUCTION SUMMARY						
	General Contractor Overhead and Profit				10%	\$32,63
	General Contractor Mobilization & bonds				4%	\$13,05
	Contingency				10%	\$32,63
			TOTAL SIT	E CONSTRUCTION	N FEES	\$78,31
			TOTAL SIT	E CONSTRUCTION	LCOST	\$404,62

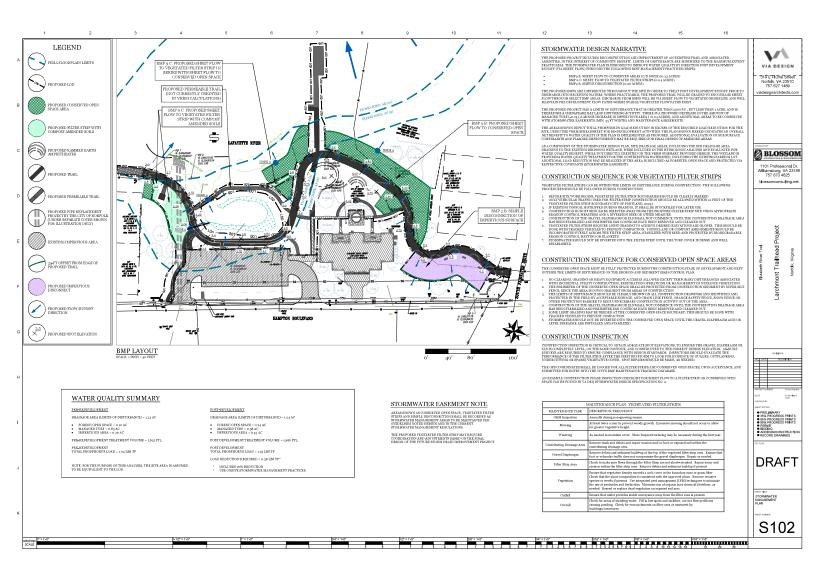





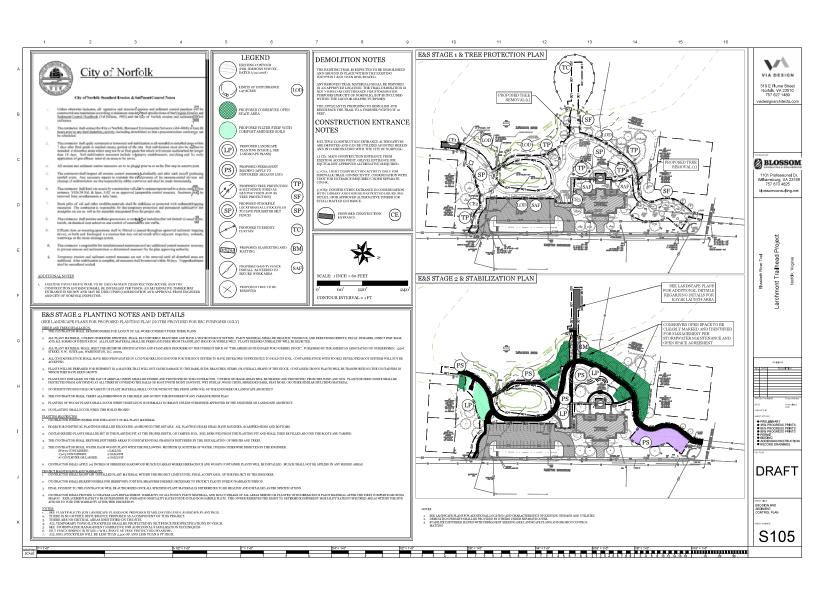


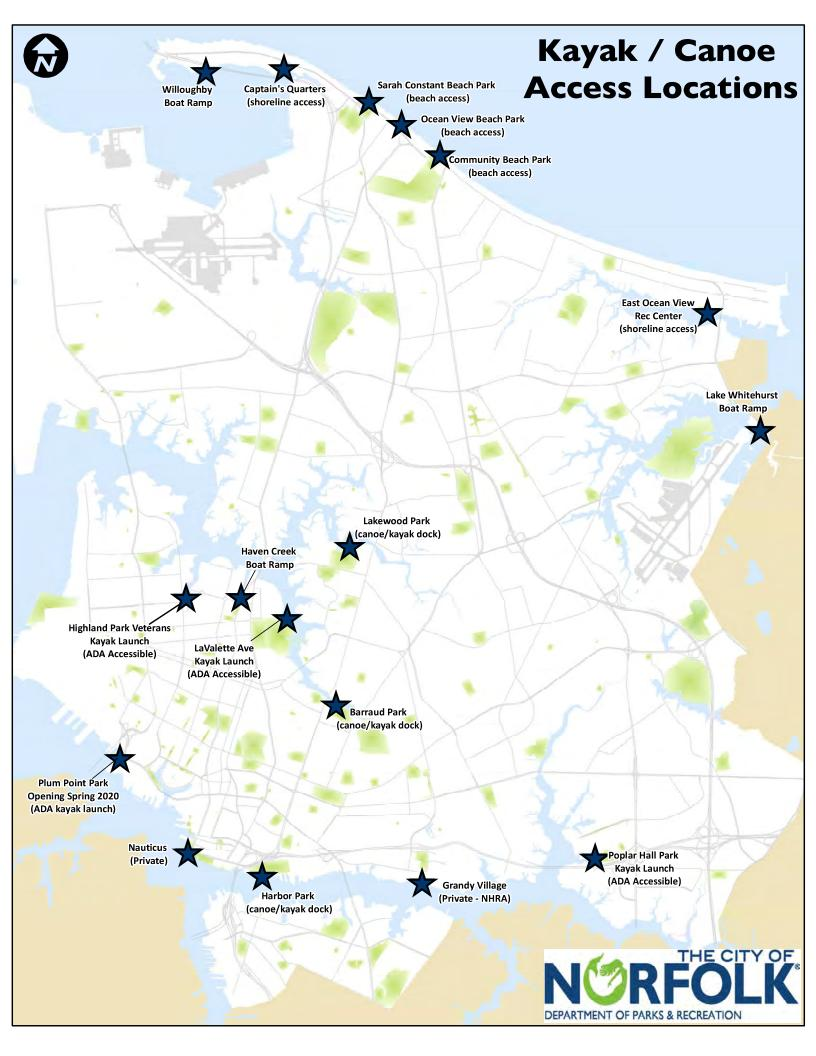












Virginia Outdoors Foundation Attn: Emily Nelson White 900 Natural Resources Dr. .

Charlottesville, VA 22903

February 8, 2023

Ste. 800



Ms. Nelson White,

I write to strongly express my support of the City of Norfolk Parks and Recreation's grant application for the Larchmont Library Trailhead improvements. Located along the river and right off Hampton Boulevard, this trailhead location is a key access point along the 10.5-mile trail. It will serve as a connector between the trail's northernmost residential neighborhoods and the educational institutions and downtown attractions to the south. Digital counters at this site saw a 121% increase in trail use in 2020, making improvements to the physical trail and support amenities for trail users more important than ever.

ADA accessibility, resilient trail infrastructure for an area prone to tidal flooding, and access to an ADA accessible kayak launch that creates a connected blueway system of launches along the Elizabeth River is crucial to connecting our residents and visitors with our city's university's, medical complexes and the educational and historical benefits of our working waterfront.

The Elizabeth River Trail is a 10.5 mile urban waterfront trail offering safe and accessible bike and pedestrian infrastructure through the city of Norfolk and particularly incorporates access and connection to the waterfront in a city where the majority of waterfront access is restricted due to military and government installations.

The Elizabeth River Trail Foundation's mission is to create an inclusive and resilient urban riverfront trail that connects and inspires people and businesses in the region. The Larchmont Library Trailhead improvements are shovel ready and critical to providing open access to the water and ensuring a safe and accessible connected trail.

Sincerely,

Kindra Greene

Kindra M. Sroene

Board of Directors

Barry Bishop Community Leader	Pete Buryk City of Norfolk	Tim Faulkner President & CEO The Breeden Company	Kevin Curran Senior Architect U.S. Army Corps of Engineers	Earl Fraley Community Leader
John Garrett Vice President TowneBank Norfolk	Jackie Glass Virginia State Delegate	Destini Harrell Community Connector & Strategist The Blessed Rogue LLC	Rachel McCall Vice President of Strategic Initiatives Downtown Norfolk Council	Andria McClellan Norfolk City Council
Chuck McPhillips Member Kaufman & Canoles	Kevin Murphy Chair, Norfolk City Planning Commission	Christine Neikirk Community Engagement Smartmouth Brewing Co	Peter Oberle Community Leader	Mel Price Principal Work Program Architects
Liz Scheessele PE, CFM, ENV SP, Stormwater Group Leader, Timmons Group	Dr. Camden Wood Selig Director of Athletics, Old Dominion University	Ann Stokes Ann P. Stokes Landscape Architects	Chris Uiterwyk Founder/CEO, IPConfigure, Inc	Melody Webb Director of Athletics Norfolk State University
Dr. Terry Whibley Women Caring, PLC				
Ex-Officio				
City of Norfolk Transit Dorian Allen	Norfolk Festevents Ted Baroody	Elizabeth River Project Marjorie Mayfield Jackson	Greater Norfolk Corporation Linda Peck	City of Norfolk Parks & Recreation Stephen Zurek

Get in touch

www.elizabethrivertrail.org | @norfolkERT

PO Box 3042, Norfolk, Virginia 23514-3042

Norfolk Water Access and Waterway Trails





